## **Route 267**

Updated: December 2011

\*\*(\*(A) Scanned) From Route 1 in Provo easterly via Columbia Drive (1230 North Street) to University Street. This route was **approved by the 1963 Legislature.** 

## 1964 Description:

Withdrawn as a route number. \*\*(\*(B) Scanned) Approved by Commission 5/8/64

**1965 Legislature:** (Transferred to jurisdiction of Provo City)

#### 1966 Description:

From SR-2 (Interstate 80) near 4200 West, east to SR-271 at Second West. \*\*(\*(C) Scanned) 10/28/66 (was portion of SR-2)

#### 1967 Legislature:

From Route 2 (Interstate 80) east via North Temple Street in Salt Lake City to Route 171.

### 1969 Legislature:

Withdrawn as a State Route and re-designated SR-186 by the 1969 Legislature.

<sup>\*</sup> Refers to resolution index page following.

<sup>\*\*</sup>Refers to Scanned Computer Resolution index on the following page.

# **Route 267**

## **COUNTY/VOLUME & RESOLUTION NUMBER**

**B.** Utah Co. 1/80 **A.** Utah Co. 1/1 C. Salt Lake Co. 1/126

## **DESCRIPTION OF RESOLUTION CHANGE**

From Route 1 in Provo easterly via Columbia Drive (A). New Road -

(1230 North ) to University Street.

SR-267 in its entirety from the State Highway (B). Delete -

System.

Old alignment of SR-2 from Approx. 4200 West easterly to 2<sup>nd</sup> West. (C). Addition -

Recommended Legislative Changes in State Road System

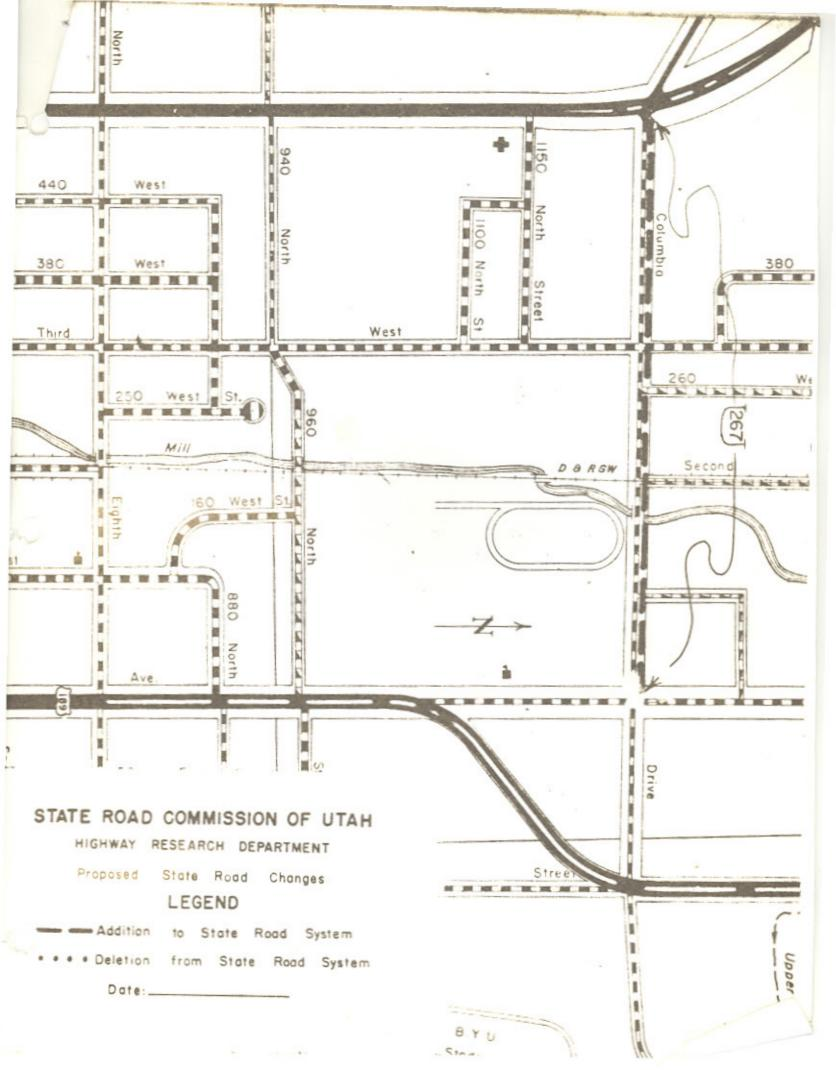
Route #267 6.000

Previous Description: (New Road)

Recommended Description: From route 1 in Provo easterly via Columbia

Drive (1230 north street) to University Street.

Comments: Commission approval, September 14, 1959



Additions and Deletions to the State and Federal-Aid Systems (Authority: Sec. 27-12-27, UCA, 1953 as Amended)

#### RESOLUTION

State Route 265 State Route 114 State Route 267

WHEREAS, it has been proposed by the Provo City Commission and
WHEREAS, to provide access to the Brigham Young University Campus
and north Provo City and

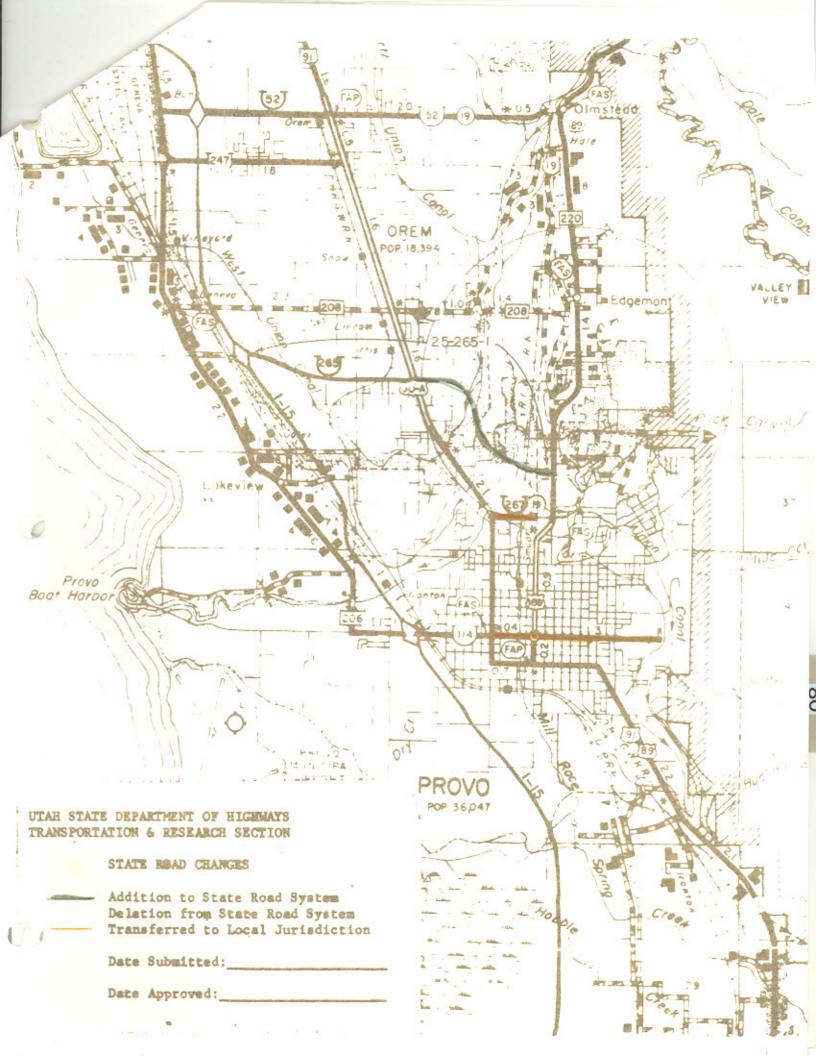
WHEREAS, to maintain continuity in the State System of Highways

NOW THEREFORE, pursuant to the authority of Section 27-12-27, UCA,

1953, AS AMENDED, it is hereby resolved as follows:

- 1. That State Route 265 be extended from its present termini at 13th South and U-1, (US-91) in Orem easterly and southeasterly to State Route 7 at 1650 North in Provo.
- That State Route 267 be deleted from the State System of Highways and transferred to the jurisdiction of Provo City.
- 3. That portion of State Route 114 commencing at a point at 5th West in Provo City easterly via Center Street to the State Mental Hospital be deleted from the State System of Highways and transferred to the jurisdiction of Provo City.
- 4. That application be made to the U. S. Department of Commerce, Bureau of Public Roads to add the proposed extension of State Route 265 to the Federal-aid System of Highways and delete the stub connection via 1230 North Street in Provo from the Federal-aid System.
- 5. That by this action Federal-aid System mileage will be increased 1.6 miles, that State System mileage will be increased 0.2 mile and Provo City "B" mileage will be increased 1.9 miles.

herewith is hereby in		
Dated this	day of	May , 1964.
		STATE ROAD COMMISSION OF UTAH
	9	The state of the
		Chairman
		Commissioner
		0000000
		Egin Oda
		Eliastron
		· ·
		Commissioner Commissioner
		Commissioner
		1 . 0
		W Idams?
		Commissioner
ATTEST:		
1) , (1	Temlen	



Change and Transfer in State Route Numbers Authority: Sec. 27-12-27, UCA, 1953, As Amended

RESOLUTION / 22rd

State Routes 2 & 267

WHEREAS, the programming of Interstate Construction Projects in Salt

Lake County from approximately 4200 West and North Temple Street, east via Inter
state Route 80 to Interstate Route 15 has resulted in the completion of Federal-Aid

Interstate Project I-IG-80-3(23)118 and,

WHEREAS, to maintain continuity in the State System of Highways, it is necessary to redesignate a portion of State Route 2 from approximately 4200 West to Second West Street in Salt Lake City and,

WHEREAS, in compliance with the resolution adopted by the Utah State Road Commission on August 20, 1962, designating Interstate Route 80 as State Route 2, as maintenance responsibility is assumed.

NOW THEREFORE, pursuant to the Authority of Section 27-12-27, UCA, 1953, AS AMENDED, it is hereby resolved as follows:

- 1. That State Route 2 be relocated to traverse the proposed alignment of Interstate Route 80 from approximately 4200 West, east to Redwood Road and then continuing east via the completed portion of Interstate Route 80 (Project I-IG-80-3 (23)118) to Interstate Route 15.
- That the former location of State Route 2 from approximately 4200
   West, east to Second West Street in Salt Lake City be designated as State Route 267.
- 3. That application be made to the U. S. Department of Commerce, Bureau of Public Roads, to transfer that portion of Federal-Aid Primary Route 2, from approximately 4200 West to Interstate Route 15, to the new location of State Route 2 and extend Federal-Aid Primary Route 34 from Interstate Route 15 west via State Route 267 to a point near 4200 West.

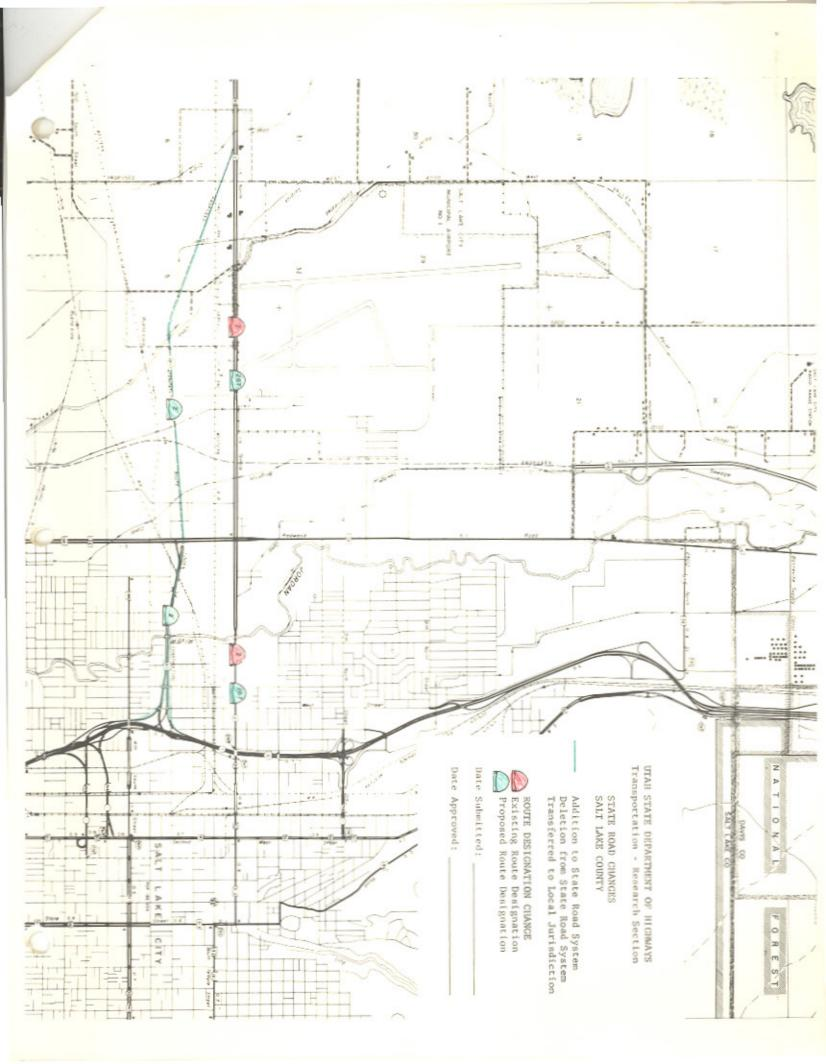
RESOLUTION
State Routes 2 & 267
Page 2

4. That by this action State	Route and Federal-Aid Primary Route mileage
will increase 4.1 + - miles.	
5. That Exhibit "A" attached	herewith illustrating the action taken
herewith is hereby incorporated as a pa	
Dated this $\gamma S^{CA}$	day of
	STATE ROAD COMMISSION OF UTAH
	Cicc Chairman
	Commissioner
	Commissioner
	Commissioner

Commissioner

ATTEST:

Exerta. Marker Secretary



# Memorandum.

## UTAH STATE DEPARTMENT OF HIGHWAYS

DATE: November 7, 1966

TO

: Harry E. Wilbert

District #2 Engineer

FROM

B. Dale Burningham

Chief Research Engineer

SUBJECT:

Transfer to a new alignment a portion of State Route 2 and addition of State Route 267, in Salt Lake County, to the State System of Highways

Effective October 28, 1966, the State Road Commission adopted a resolution transferring a portion of State Route 2, to traverse the proposed alignment of Federal-Aid Interstate Route 80 from approximately 4200 West, east to Redwood Road and then east via the completed portion of Interstate Route 80 to Federal-Aid Interstate Route 15.

By this action the former alignment of State Route 2 from approximately 4200 West, thence east to Second West Street is designated as State Route 267.

The maintenance responsibility section numbers are as follows:

18-2-1 Tocale County line to State Route 267 at 4200 West.

18-2-2 State Route 267 at 4200 West, east to I-15 and I-80 Interchange at 2nd South.

18-267-1 State Route 2 (I-80) east to State Route 271 at 2nd West.

Transmitted herewith is a copy of the aforementioned resolution and a location map.

Transmittal

Same Hemo Sent To:

W. L. Anderson
Ralph Murdock
Dean R. Steed
Porter Gooch
James Booth
Lillian J. Witkowski
Keith Vorwaller
Garn Henderson
Bruce Fjeldsted
Janiel Little

Chauncey Powis
R. A. Gillis
John B. Skeves
Gerald Matthews
Wallace J. Liddle
David Sargent
Eva McZwan
Alex E. Mansour
Keith Rosevear
John W. Homer

Evelyn Crill
Ezra Christensen
E. Paul Gilgen
R. W. Griffin
Jim West
Blaine J. Kay
Ellen Wandel
Don Jensen

ERosevear/blw